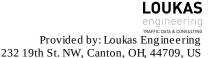
Tue Jan 23, 2018 Full Length (6AM-7PM)

All Classes (Lights, Articulated Trucks, Buses and Single-Unit Trucks, Pedestrians)

All Movements

ID: 488742, Location: 40.051306, -83.181219



Leg Direction	Cosgr South	ay Rd. oound					East Westbo	und					Cosgra Northb						Homest Eastbou		Park dri	ve			
Time	R	T	L	U	App	Ped*	R	T	L	U	App I	e d*	R	T	L	U	App	Pe d*	R	T	L	U	App	Ped*	Int
Hourly Total	1	500	55	0	556	0	52	0	21	0	73	0	35	271	1	0	307	0	0	0	0	0	0	0	936
Total	36	4373	160	3	4572	0	120	1	52	0	173	0	99	3896	31	1	4027	0	23	0	5	0	28	1	8800
% Approach	0.8%	95.6%	3.5%	0.1%	-	-	69.4%	0.6%	30.1%	0%	-	-	2.5%	96.7%	0.8%	0%	-	-	82.1%	0%	17.9% 0	%	-	-	-
% Total	0.4%	49.7%	1.8%	0% !	52.0%	-	1.4%	0%	0.6%	0%	2.0%	-	1.1%	44.3%	0.4%	0%	45.8%	-	0.3%	0%	0.1% 0	%	0.3%	-	-
Lights	36	4276	160	3	4475	-	118	1	50	0	169	-	95	3827	30	1	3953	-	2.2	0	5	0	27	-	8624
% Lights	100%	97.8%	100%	100% 9	97.9%	-	98.3%	100%	96.2%	0%	97.7%	-	96.0%	98.2%	96.8%	100%	98.2%	-	95.7%	0%	100% 0	% 9	6.4 %	-	98.0%
Artic ulate d Truc ks	0	13	0	0	13	-	0	0	0	0	0	-	0	4	1	0	5	_	1	0	0	0	1	-	19
% Articulated Trucks	0%	0.3%	0%	0%	0.3%	-	0%	0%	0%	0%	0%	-	0%	0.1%	3.2%	0%	0.1%	_	4.3%	0%	0% 0	%	3.6%	-	0.2%
Buses and Single-Unit Trucks	0	84	0	0	84	-	2	0	2	0	4	_	4	65	0	0	69		0	0	0	0	0	-	157
% Buses and Single-Unit Trucks	0%	1.9%	0%	0%	1.8%	_	1.7%	0%	3.8%	0%	2.3%	-	4.0%	1.7%	0%	0%	1.7%	-	0%	0%	0% 0	%	0%	_	1.8%
Pedestrians	-	-	-	-	-	0	-	-	-	-	-	0	-	-	-	-	-	0	-	-	-	-	-	1	
% Pedestrians	-	-	-	-	-	-	-	-	-	-	-	-	-	-	-	-	-	-	-	-	-	-	- 1	100%	-

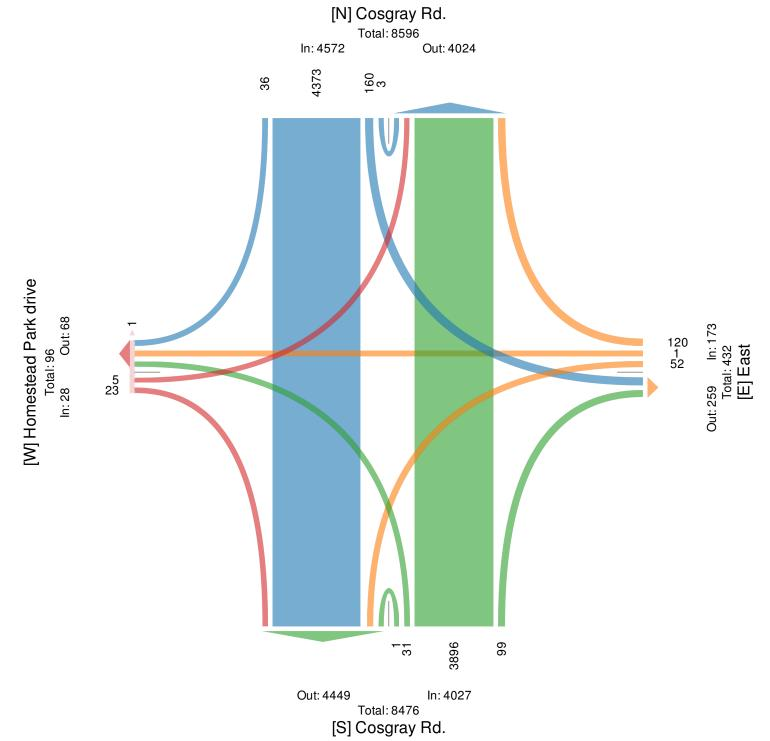
^{*}Pedestrians and Bicycles on Crosswalk. L. Left, R. Right, T. Thru, U. U-Turn

Tue Jan 23, 2018 Full Length (6AM-7PM)

All Classes (Lights, Articulated Trucks, Buses and Single-Unit Trucks, Pedestrians) All Movements

ID: 488742, Location: 40.051306, -83.181219





Tue Jan 23, 2018

AM Peak (7:15AM - 8:15AM)

 $All\ Classes\ (Lights,\ Articulated\ Trucks,\ Buses\ and\ Single-Unit\ Trucks,\ Pedestrians)$

All Movements

ID: 488742, Location: 40.051306, -83.181219



Le g	Cosgra	ay Rd.					East						Cos	gray	Rd					Home	s te a	ıd Pa	rk d	rive		
Dire ction	Southb	oound					We s	tbo					Nor	thbo	unc	i				Eastbo	un	d				
Time	R	T	L	U	App 1	Ped*	R	T	L	U	App	Pe d*	R		T	L	U	Ap	p Ped*	R	T	L	U	App	Pe d*	Int
2018-01-23																										
7:15AM	1	81	0	0	82	0	0	0	0	0	0	0	0	1	51	0	0	15	1 0	0	0	0	0	0	0	233
7:30AM	0	72	0	0	72	0	0	0	0	0	0	0	0	1	80	0	0	18	0 0	0	0	0	0	0	0	252
7:45AM	1	69	0	0	70	0	0	0	0	0	0	0	0	1	86	0	0	18	6 0	0	0	0	0	0	0	256
8:00AM	0	74	0	0	74	0	0	0	0	0	0	0	0	1	37	1	0	13	8 0	1	0	0	0	1	0	213
Total	2	296	0	0	298	0	0	0	0	0	0	0	0	6	54	1	0	65	5 0	1	0	0	0	1	0	954
% Approach	0.7%	99.3%	0%	0%	-	-	0%	0%	0%	0%	-	-	0%	99.8	%	0.2%	0%			100%	0%	0%	0%	-	-	-
% Total	0.2%	31.0%	0%	0%	31.2%	-	0%	0%	0%	0%	0 %	-	0%	68.6	%	0.1%	0%	68.7	% -	0.1%	0%	0%	0%	0.1%	-	-
PHF	0.500	0.914	-	-	0.909	-	-	-	-	-	-	-	-	0.8	79	0.250	-	0.88	0 -	0.250		-	-	0.250	-	0.932
Lights	2	288	0	0	290	-	0	0	0	0	0	-	0	6	50	1	0	65	51 -	1	0	0	0	1	-	942
% Lights	100%	97.3%	0%	0%	97.3%	-	0%	0%	0%	0%	-	-	0%	99.4	%	100%	0%	99.4	% -	100%	0%	0%	0%	100%	-	98.7%
Artic ula te d																										
Trucks	0	2	0	0	2	-	0	0	0	0	0	-	0		0	0	0		0 -	0	0	0	0	0	-	2
% Articulated																										
Trucks	0%	0.7%	0%	0%	0.7%	-	0%	0%	0%	0%	-	-	0%	0	%	0%	0%	0	% -	0%	0%	0%	0%	0 %	-	0.2%
Buses and																										
Single-Unit Trucks	0	6	0	0	6	-	0	0	0	0	0	-	0		4	0	0		4 -	0	0	0	0	0	-	10
% Buses and																										i i
Single-Unit																										
Trucks	0%	2.0%	0%	0%	2.0%	-	0%	0%	0%	0%	-	-	0%	0.6	%	0%	0%	0.6	% -	0%	0%	0%	0%	0 %	-	1.0%
Pe de strians	-	-	-	-	-	0		-	-	_	-	0			-	-	-		- 0	-	_			-	0	
% Pedestrians	-	-	-	-	-	-	-	-	-	-		-	-		-	-	-			-	-		-		-	-

^{*}Pedestrians and Bicycles on Crosswalk. L: Left, R: Right, T: Thru, U: U-Turn

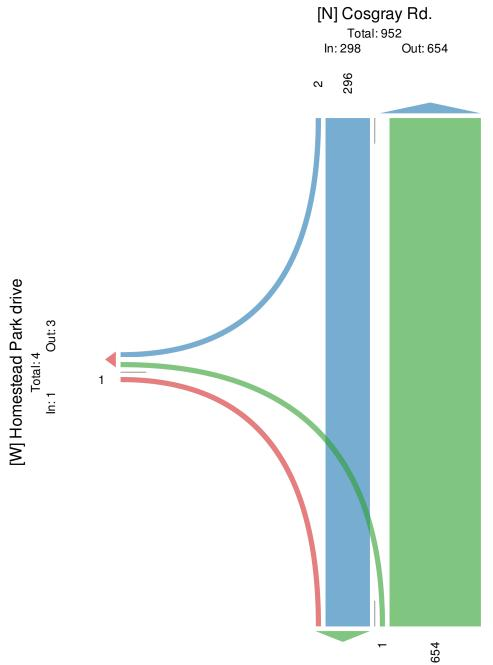
Tue Jan 23, 2018 AM Peak (7:15AM - 8:15AM)

All Classes (Lights, Articulated Trucks, Buses and Single-Unit Trucks, Pedestrians) All Movements

ID: 488742, Location: 40.051306, -83.181219



Provided by: Loukas Engineering 232 19th St. NW, Canton, OH, 44709, US



Out: 297 In: 655 Total: 952 [S] Cosgray Rd.

Tue Jan 23, 2018

Midday Peak (1:45PM - 2:45PM)

All Classes (Lights, Articulated Trucks, Buses and Single-Unit Trucks, Pedestrians)

All Movements

ID: 488742, Location: 40.051306, -83.181219



Leg	Cosgr	ay Rd.					East						Cosgra	y Rd.					Homeste	ad	Park dr	ive			
Dire ction	Southl	oound					Westbo	und	l				Northb	ound					Eastbou	nd					
Time	R	T	L	U	App I	Pe d*	R	T	L	U	App	Pe d*	R	T	L	U	App P	e d*	R	T	L	U	App F	e d*	Int
2018-01-23 1:45PM	0	60	2	0	62	0	0	0	2	0	2	0	3	38	0	0	41	0	0	0	0	0	0	0	105
2:00PM	1	43	0	0	44	0	0	0	0	0	0	0	2	40	2	0	44	0	3	0	0	0	3	0	91
2:15PM	0	46	1	0	47	0	2	0	0	0	2	0	1	46	0	0	47	0	0	0	0	0	0	0	96
2:30PM	2	82	1	0	85	0	0	0	0	0	0	0	0	53	2	0	55	0	0	0	1	0	1	0	14 1
Total	3	231	4	0	238	0	2	0	2	0	4	0	6	177	4	0	187	0	3	0	1	0	4	0	433
% Approach	1.3%	97.1%	1.7%	0%	-	-	50.0%	0%	50.0% ()%	-	-	3.2%	94.7%	2.1%	0%	-	-	75.0% 0	% 2	25.0% (0%	-	-	-
% Total	0.7%	53.3%	0.9%	0%	55.0%	-	0.5%	0%	0.5% ()%	0.9%	-	1.4%	40.9%	0.9%	0%	43.2%	-	0.7% 0	%	0.2% (0%	0.9%	-	-
PHF	0.375	0.704	0.500	-	0.700	-	0.250	-	0.250	-	0.500	-	0.500	0.835	0.500	-	0.850	-	0.250	-	0.250	-	0.333	-	0.768
Lights	3	225	4	0	232	-	1	0	1	0	2	-	4	172	3	0	179	-	2	0	1	0	3	-	416
% Lights	100%	97.4%	100%	0%	97.5%	-	50.0%	0%	50.0% ()% !	50.0%	-	66.7%	97.2%	75.0%	0%	95.7%	-	66.7% 0	%	100% (0%	75.0%	-	96.1%
Articulated Trucks	0	1	0	0	1	-	0	0	0	0	0	-	0	1	1	0	2	-	1	0	0	0	1	_	4
% Articulated Trucks	0%	0.4%	0%	0%	0.4 %	-	0% (0%	0% ()%	0%	-	0%	0.6%	25.0%	0%	1.1%	-	33.3% 0	%	0% (0% :	25.0%	_	0.9%
Buses and Single-Unit Trucks	0	5	0	0	5	-	1	0	1	0	2	-	2	4	0	0	6	_	0	0	0	0	0	_	13
% Buses and Single-Unit Trucks	0%	2.2%	0%	0%	2.1%	-	50.0% (0%	50.0% ()% :	50.0%	-	33.3%	2.3%	0%	0%	3.2%	_	0% 0	1%	0% (0%	0%	_	3.0%
Pedestrians	-	-	-	-	-	0	-	-	-	-	-	0	-	-	-	-	-	0	-	-	-	-	-	0	
% Pedestrians	-	-	_	-	-	-	-	-	-	-	-	-	-	-	-	-	-	-	-	-	-	-	-	-	-

^{*}Pedestrians and Bicycles on Crosswalk. L: Left, R: Right, T: Thru, U: U-Turn

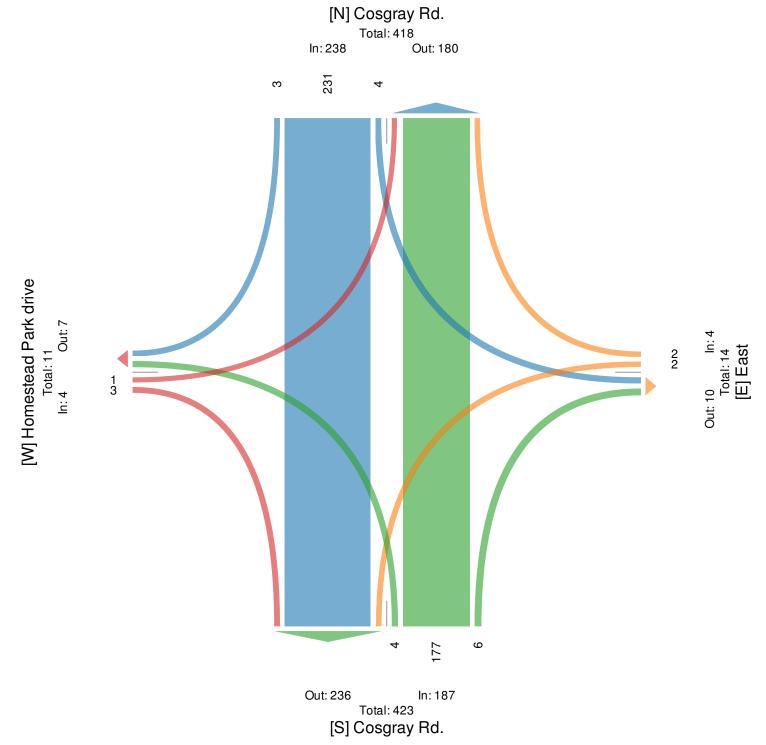
Tue Jan 23, 2018 Midday Peak (1:45PM - 2:45PM)



All Classes (Lights, Articulated Trucks, Buses and Single-Unit Trucks, Pedestrians)
All Movements

Provided by: Loukas Engineering 232 19th St. NW, Canton, OH, 44709, US

ID: 488742, Location: 40.051306, -83.181219



Tue Jan 23, 2018

PM Peak (5PM - 6PM) - Overall Peak Hour

All Classes (Lights, Articulated Trucks, Buses and Single-Unit Trucks, Pedestrians)

All Movements

ID: 488742, Location: 40.051306, -83.181219



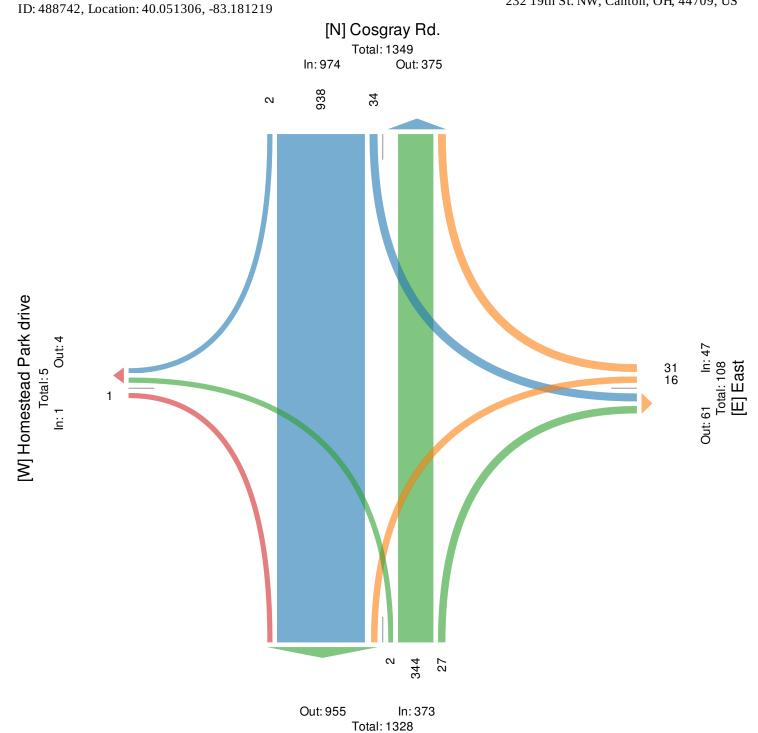
Le g	Cosgra	ay Rd.					East						Cosgr	ay Rd.					Homes	tead	l Par	k dr	ive		
Direction	Southl	ound					Westbo	ınd					Northb	ound			Eastbo								
Time	R	T	L	U	App Pe	d*	R	T	L	U	App I	e d*	R	T	L	U	App Pe	d*	R	T	L	U	App P	e d*	Int
2018-01-23																									
5:00PM	1	225	8	0	234	0	9	0	3	0	12	0	4	85	1	0	90	0	1	0	0	0	1	0	337
5:15PM	1	253	4	0	258	0	6	0	4	0	10	0	2	76	0	0	78	0	0	0	0	0	0	0	346
5:30PM	0	242	9	0	251	0	9	0	4	0	13	0	6	85	1	0	92	0	0	0	0	0	0	0	356
5:45PM	0	218	13	0	231	0	7	0	5	0	12	0	15	98	0	0	113	0	0	0	0	0	0	0	356
Total	2	938	34	0	974	0	31	0	16	0	47	0	27	344	2	0	373	0	1	0	0	0	1	0	1395
% Approach	0.2%	96.3%	3.5%	0%	-	-	66.0% ()% :	34.0% ()%	-	-	7.2%	92.2%	0.5%	0%	-	-	100%	0% (0% ()%	-	-	-
% Total	0.1%	67.2%	2.4%	0%	69.8%	-	2.2% ()%	1.1% ()%	3.4 %	-	1.9%	24.7%	0.1%	0%	26.7%	-	0.1%	0% (0% ()%	0.1%	-	-
PHF	0.500	0.927	0.654	-	0.944	-	0.861	-	0.800	-	0.904	-	0.450	0.878	0.500	-	0.825	-	0.250	-	-	- (0.250	-	0.980
Lights	2	924	34	0	960	-	31	0	16	0	47	-	27	341	2	0	370	-	1	0	0	0	1	-	1378
% Lights	100%	98.5%	100%	0%	98.6%	-	100% ()%	100% ()%	100%	-	100%	99.1%	100%	0%	99.2%	-	100%	0% (0% ()% 1	100%	-	98.8%
Artic ulate d																									
Trucks	0	4	0	0	4	-	0	0	0	0	0	-	0	1	0	0	1	-	0	0	0	0	0	-	5
% Articulated																									
Trucks	0%	0.4%	0%	0%	0.4 %	-	0% ()%	0% ()%	0%	-	0%	0.3%	0%	0%	0.3%	-	0%	0% (0% ()%	0 %	-	0.4%
Buses and																									
Single-Unit Trucks	0	10	0	0	10		0	0	0	0	0		0	2	0	0	2		0	0	0	0	0		12
% Buses and	0	10	0	0	10		0	- 0	0	U	- 0		0		U	0		-	U	U	0	0	U		12
Single-Unit																									
Trucks	0%	1.1%	0%	0%	1.0%	-	0% ()%	0% ()%	0%	_	0%	0.6%	0%	0%	0.5%	-	0%	0% (0% ()%	0 %	-	0.9%
Pedestrians	-	-	-	-	-	0	-	-	-	-	-	0	-	-	-	-	-	0	-	-	-	-	-	0	
% Pedestrians	-	-	-	-	-	-	-	-	-	-	-	-	-	-	-	-	-	-	-	-	-	-	-	-	-

^{*}Pedestrians and Bicycles on Crosswalk. L: Left, R: Right, T: Thru, U: U-Turn

Tue Jan 23, 2018 PM Peak (5PM - 6PM) - Overall Peak Hour All Classes (Lights, Articulated Trucks, Buses and Single-Unit Trucks, Pedestrians) All Movements



Provided by: Loukas Engineering 232 19th St. NW, Canton, OH, 44709, US



[S] Cosgray Rd.